Disaster Preventive Urban Development

UR's Support for Restoration in Recovery after the Great East Japan Earthquake

10 October 2016

Tatsuya Satomi

Director, Office for Support of Earthquake Disaster Reconstruction

Urban Renaissance Agency

―― 街に、ルネッサンス ―――



一日も早い復興へ 全力で取り組んでいます



- 1. UR's profile(outline of our business)
- 2. Damage by tsunami caused by the Great East Japan Earthquake
- 3. Outline of UR Disaster Recovery Support Activities (including case examples)
- 4. Preparation for the future
 - 1 against urban disaster in Tokyo
 - ② against the Nankai Trough Earthquake

1. UR's profile



Overview of organization

English Name	Urban Renaissance Agency (Independent Administrative Agency)	1.1
Date of Establishment	July 1, 2004	
Head office	Yokohama	Ş
Capital	1.0611 trillion yen (as of March 31, 2015)	
Basis laws	Act on the Urban Renaissance Agency, Independent Administrative Agency (Act No.100 of 2003) Act on General Rules for Independent Administrative Agency (Act No. 103 of 1999)	Mer and M
Competent Minister	Minister of Land, Infrastructure, Transport and Tourism	L.
Full-time personnel	3,196 (as of April 1, 2016)	

Head office (Yokohama i-land tower)

History

Land Development Japan Housing Corporation 1975~	Housing an Development Co 1981~		t Urban Renaissance Agency (Incorporated Administrative Agency) 2004~
1974~	Japan Regional D	evelopment Corporation	

1. Outline of UR Business

- □ To promote Urban Renewal Project with high political significance such as projects accompanied by a large scale infrastructure development or improvement of densely populated area, etc. while maintaining division of roles with private sector and municipalities.
- □ To support for the reconstruction of disaster-stricken area of Great East Japan Earthquake and the strengthening the urban disaster prevention function.
- □ To supply rental housing necessary for the society including providing safety network function to those vulnerable to housing for the elderly or household with small children, which are short in supply.

Urban Rejuvenation

UR promotes Urban Renewal in collaboration with Private Business and local authority.

- To promote Urban Renewal
- To coordinate Vision, Planning, Conditions
- To join the project as a partner

Disaster Restoration

UR supports the reconstruction of disaster-stricken area and the strengthening of urban disaster prevention function.

To promote building disaster resilient urban area

Rental Housing

UR properly manages rental housing and provides rich living space.


- To manage rental housing through cherishing trust relationship with around 748,000 residents (as of the end of March 2014)
- To promote to live in the urban center, to secure stable rental housing for elderly, to improve child care environment.

New Town Development

UR aims at building urban area that provides safe and comfortable life in the suburbs

- To advance safe, secure, and eco-friendly city building coping with aging population and lower birthrate
- To realize attractive suburban life or local living
- To complete promptly new town business





街に、ルネッサンス

UR都市機構

Toyosu 2-Chome (Tokyo)



©Onagawa T.•Chuou Fukken C• Futaba Design

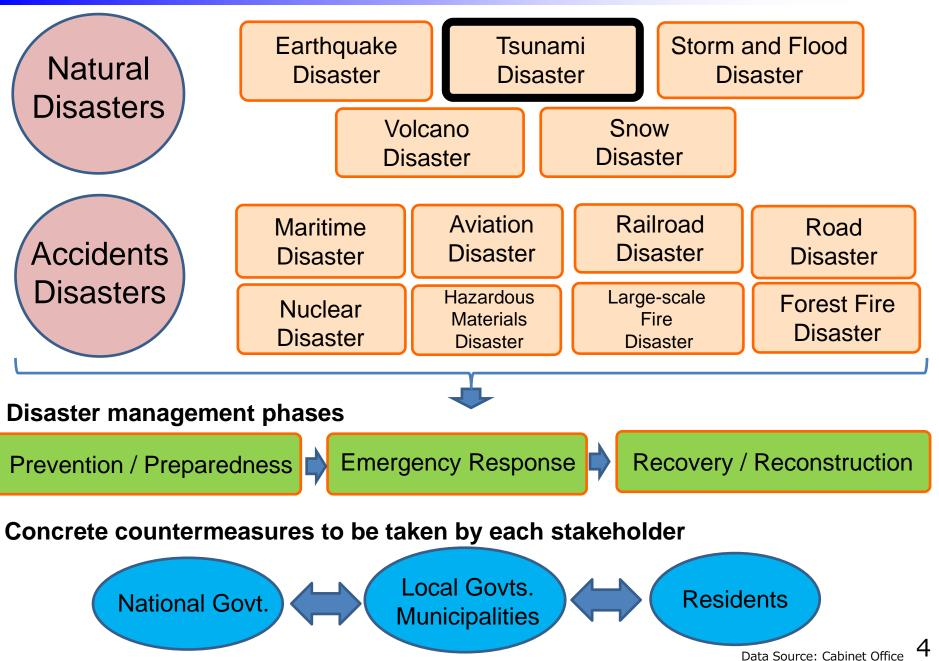


Oshima 6-Chome Danchi (Tokyo)



2. All Disaster Types / Disaster Management Plan



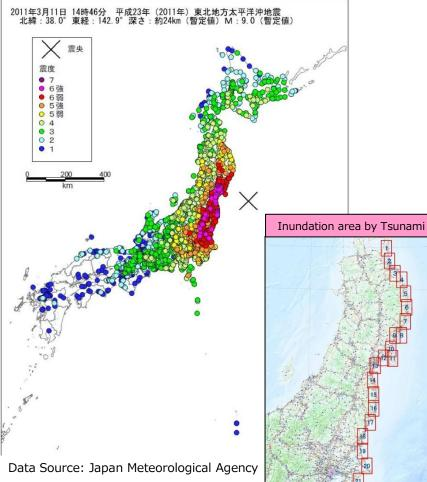


2. Damage by the Great East Japan Earthquake (1)



Seismic intensity map in the Great East Japan Earthquake

Damaged area is widespread



Comparison with the Sumatra-Andaman Earthquake(2004, resulting in the Indian Ocean tsunami)

		the Great East Japan Earthquake	the Sumatra- Andaman Earthquake
	Date	Mar 11,2011	Dec 26,2004
Ν	Magnitude	9.0	9.1
	Dead	15,892 ^{※3}	35,322 ^{%1} in Sri Lanka (126,732 ^{%2} in total)
	Missing	2,573 ^{×3}	5,637 ^{%1} in Sri Lanka (93,662 ^{%2} in total)

%1: cited from the Wikipedia

%2: as of Mar 30, 2005, Cabinet Office

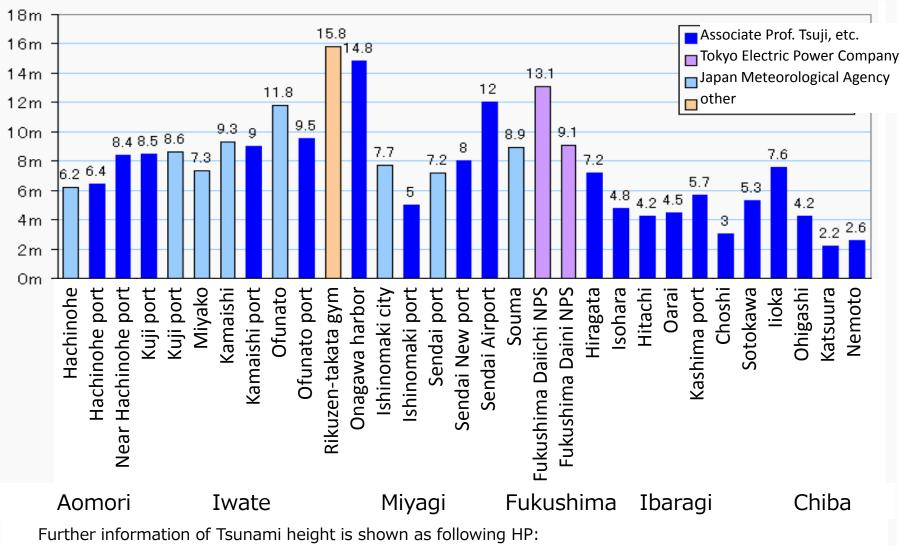
%3: as of Aug 10, 2015, National Police Agency

Data source: Geospatial Information Authority of Japan

2. Damage by the Great East Japan Earthquake (2)



A range of the damage by Tsunami is widespread from Tohoku to Kanto



http://www.coastal.jp/tsunami2011/index.php?Field%20survey%20results

2. Coastal areas attacked by tsunami





3. Outline of UR Disaster Recovery Support Activities 🔟 🗷 UR 🛛 🗰

UR has supported town development consisting of restoration, formulation of a reconstruction plan, and urban restoration including urban reconstruction projects and emergency public housing project upon request of the national or local government.

(as of August 1, 2016)

1	Restoration support (from March 2011)	 (1) A total of 970 UR rental housing provided (2) Around 8 hectares of UR land provided for the construction of emergency temporary housing (3) A total of 181 technical personnel dispatched to construct emergency temporary housing (4) A total of 3 technical personnel to check safety of the building land
2	Support to laying down restoration plans (from April 2011)	A total of 62 personnel dispatched to 1 prefecture and 18 villages, towns and cities in Iwate, Miyagi and Fukushima prefectures.
3	Support in restoration work (from Jan. 2012)	 Conclusion of memorandums and agreements with 22 municipalities in disaster-stricken areas to promote restoration through urban development UR supports ①22 urban reconstruction projects and ②85 public housing projects, according to the request from municipalities in disaster-stricken areas.

3. UR Disaster Reconstruction Support



Based on relevant laws, UR carries out the following projects by consignment and request by disaster-stricken municipalities.

1) Land Readjustment Project

Land development on higher ground for relocation, land elevation of disaster-stricken areas, development of roads, residential land development

2) Collective Relocation Promotion Project for Disaster Prevention Purchase of affected residential land, and group relocation to higher ground

3) Development of Business Revitalization Bases

4) Disaster Resilience Enhancement Project of Fishing Communities Land elevation in fishing communities and improvement of roads, drainage, etc.

5) Building / Transfer of Public Housing for Displaced People Rental housing for people who lost their houses in the disaster

< Project costs > (1) – (4) are fully borne by the central government. (5) is covered by the central government (7/8) and by the local authorities (1/8). 3. UR's main support menu for urban restoration

1. Urban reconstruction projects (a total of 22 districts, 1,300 hectares in 12 municipalities)

OUR implements land readjustment projects and collective relocation promoting projects committed by the disaster-stricken municipalities



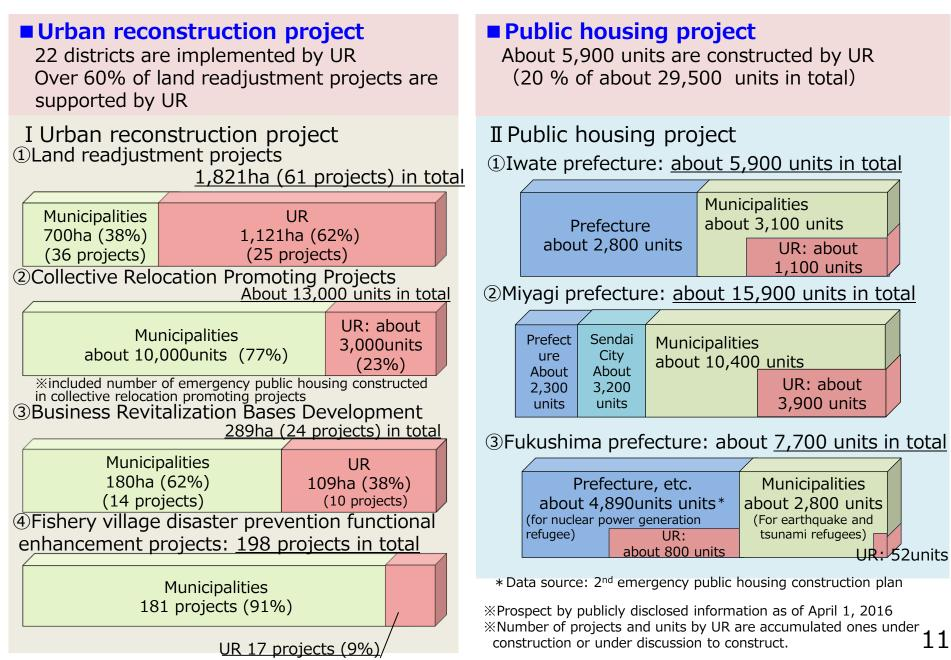
Public housing projects (a total of 5,880 housing units in 51 districts in 16 municipalities)

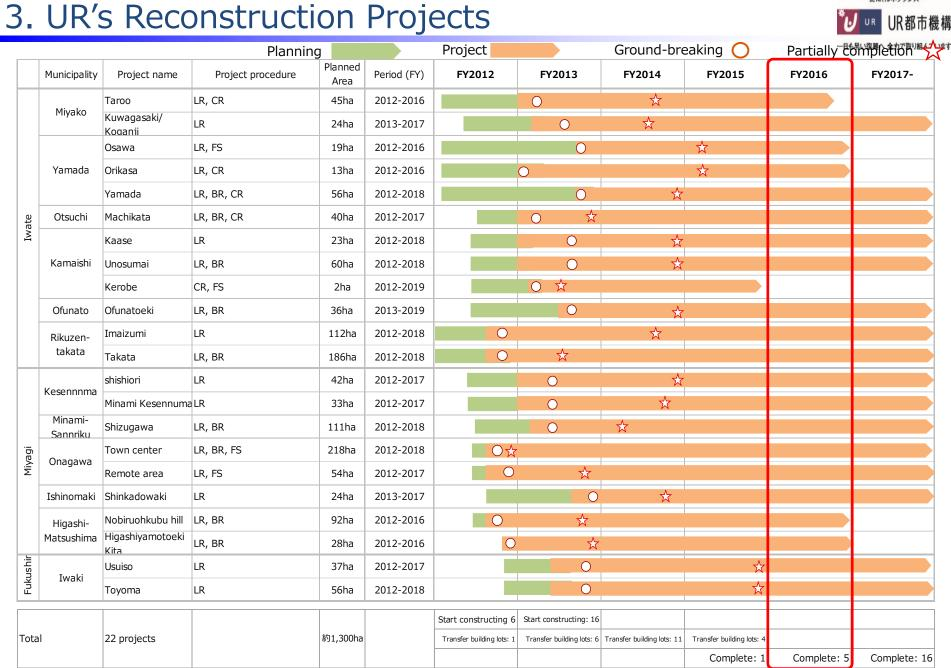
OUR constructs public housing and transfers to the municipalities according to their requests



3. Proportion of UR supporting projects in the whole



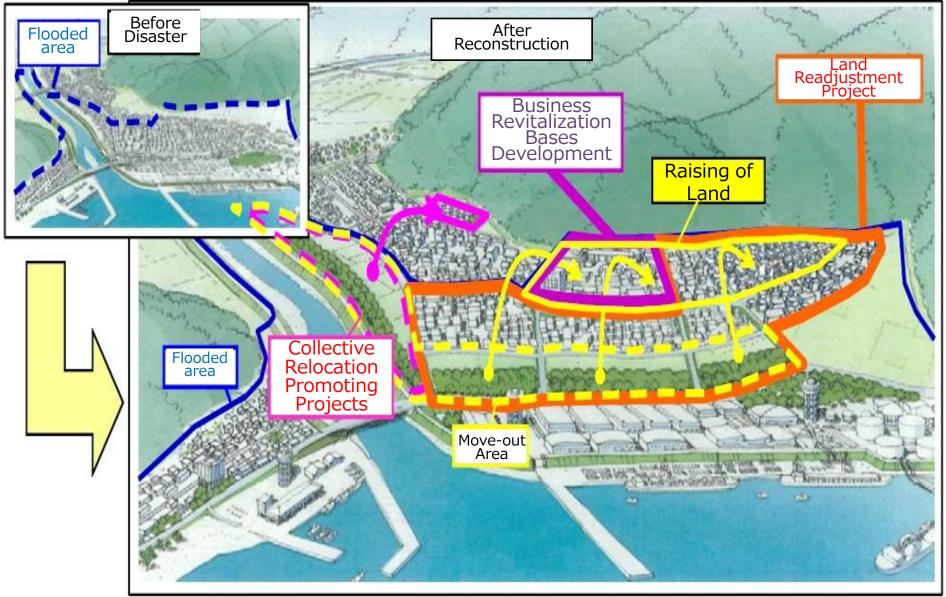




LR: Land Readjustment Project, CR: Collective Relocation Promoting Projects, BR: Business Revitalization Bases Development, FS: Fishery village disaster prevention functional enhancement projects, FY: Fiscal Year %Related project may be implemented after the major project completed. 街に、ルネッサンス

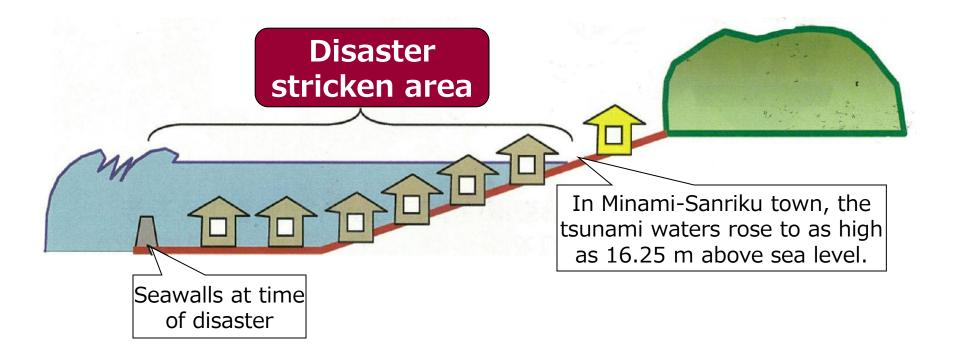
3. Illustration of Reconstruction (1)





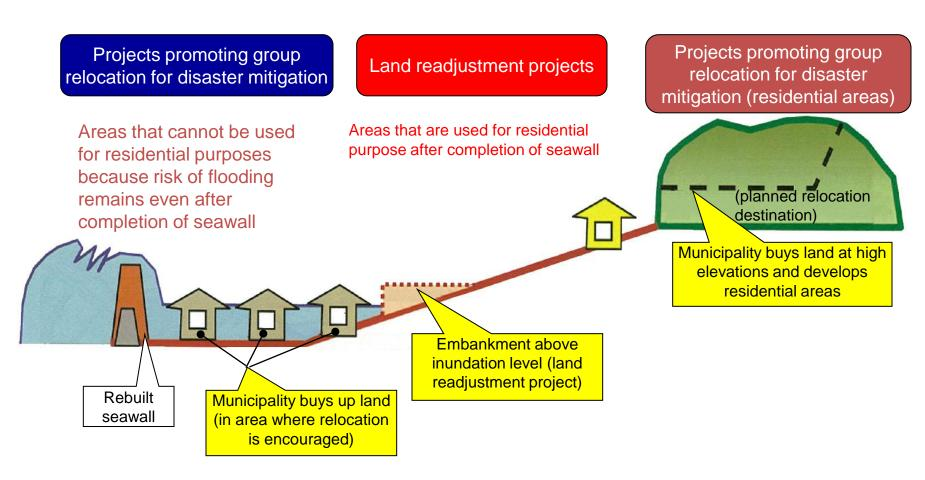


1. Status at time of disaster



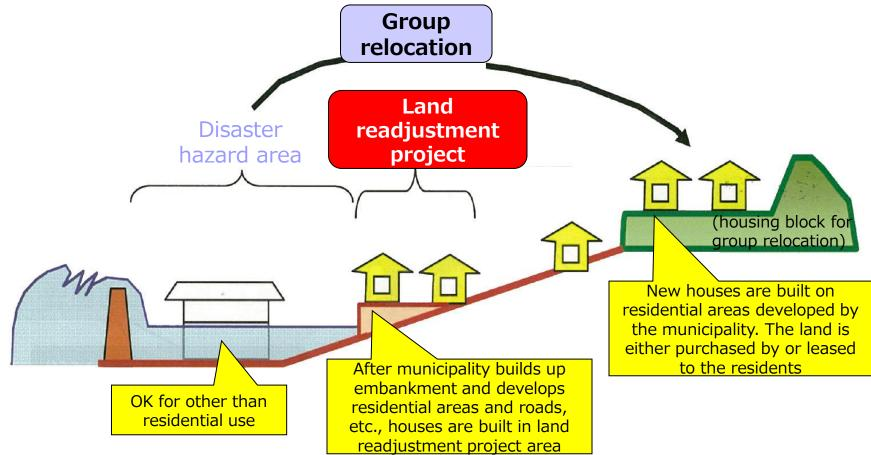


2.Collective relocation promoting project and Land readjustment projects (Under construction)



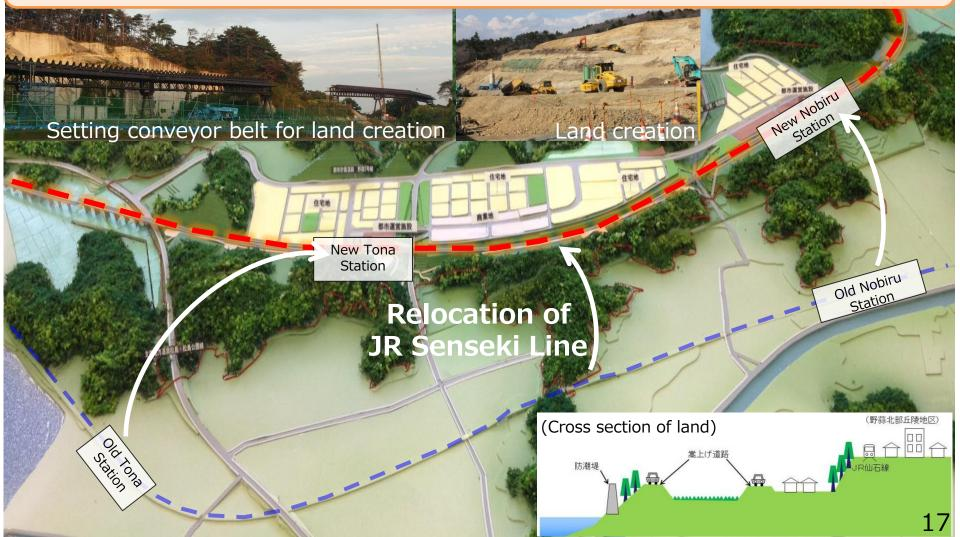


3. Collective relocation promoting project, and Land readjustment projects (After the construction)



3. 【Case 1】Nobiru Hokubu Project, Higashimatsushima city 💹

- y ⁽⁾ UR都市機構
- OUR developed a new urban area on the hill and relocated JR Senseki Line in May 2015 in land readjustment project, at a time. (448 building lots for housing, 1 childcare supporting facility, etc. were completed and transferred in FY 2015)
- ○UR reduced construction time by carrying 3,000,000 m³ surplus soil by temporary conveyor belt, proposed by private contractor.



3. [Case 1] Nobiru Hokubu Project, Higashimatsushima city

- UR transferred construction site for JR Senseki Line by July 2014, reducing time by utilizing conveyor belt to carry lots of surplus soil.
- It could make possible that JR Senseki Line, the most important local railway, was opened in May 2015, on schedule.
- UR will transfer all building lots for housing in FY 2016 and emergency public housing in 2017.



Data Source: Higashimatsushima city HP

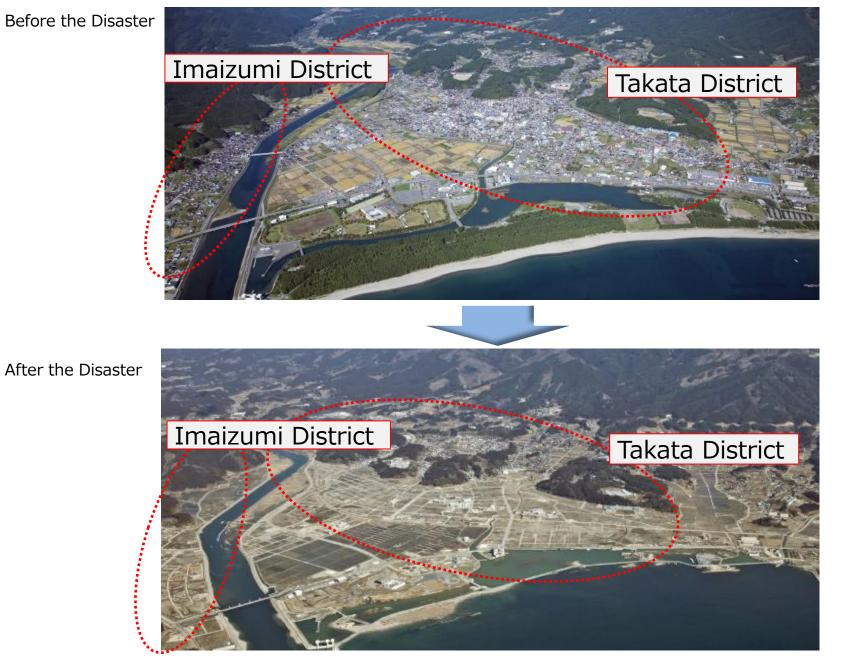




3. [Case 2] Takata & Imaizumi District, Rikuzentakata city





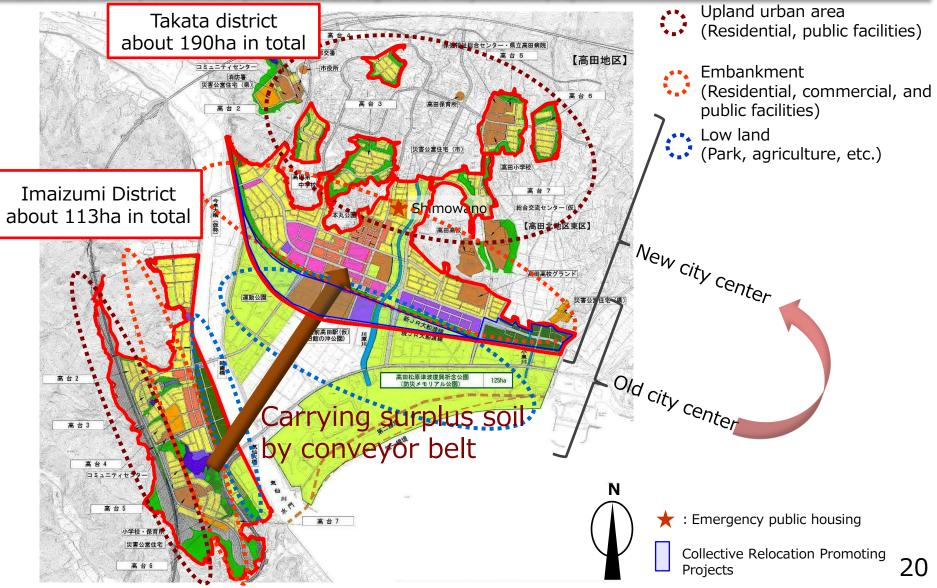


3. [Case 2] Takata & Imaizumi District, Rikuzentakata city



一日も早い復興へ 全力で取り組んでいま

- Old city center in Tsunami stricken area is planned to relocate closer to hilly area and constructed on the embankment over Tsunami level.
- New city center is planned to be compact.
- Relocation of city center is implemented through land readjustment project.



3. [Case 2] Takata & Imaizumi District, Rikuzentakata city





View from the Hill in Imaizumi district (as of July 2014)

% The crusher and conveyor belt was removed from Sep. 2015 to Feb. 2016

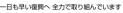
%The suspension bridge to convey sands was removed from April to Sep. 2016

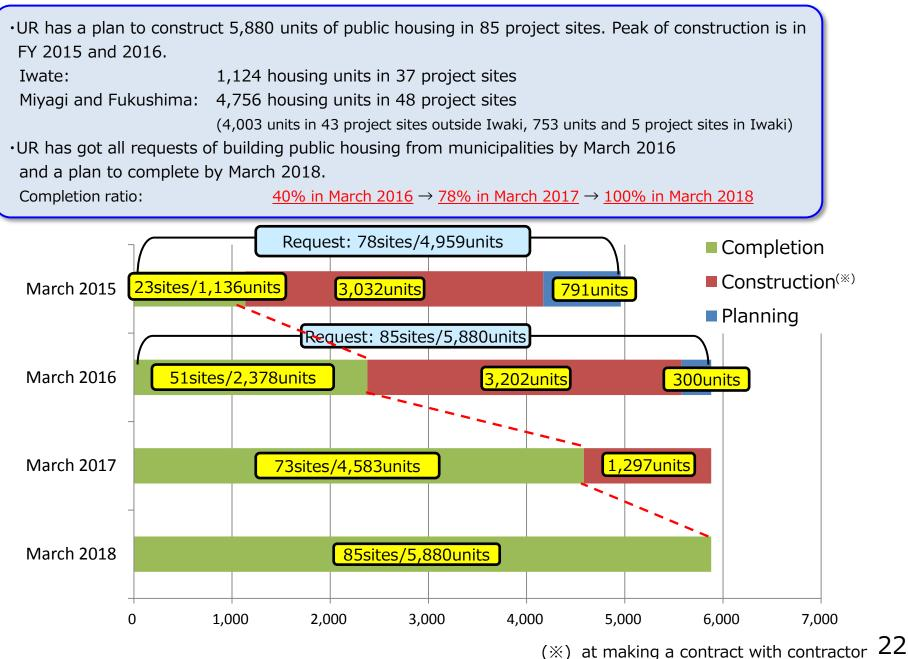
> View of Takata district, raising the level of embankments (as of Oct. 2015)



3. Construction schedule of Public housing by UR



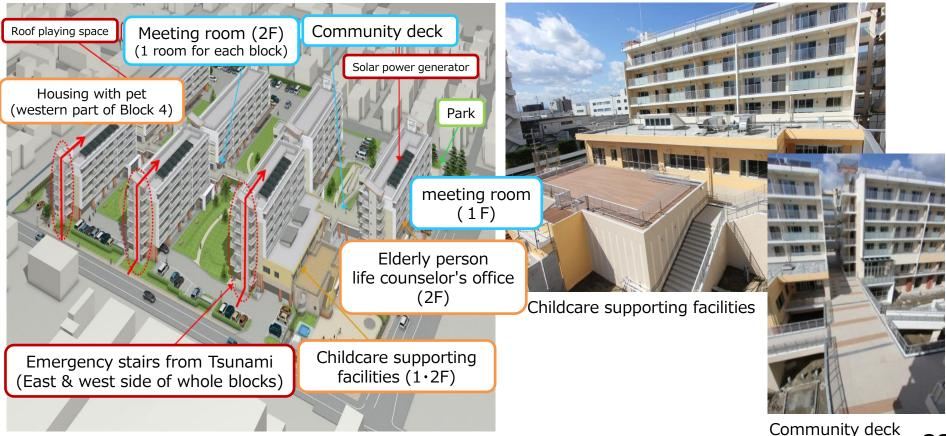




3. [Case] Sakuragi district, Tagajo city



- •Place residential floor, community traffic line and space over 2nd floor against Tsunami
- •Place community deck on the 2nd floor, using emergency traffic line
- •Place elderly person life counselor's office and childcare supporting facilities
- •Place meeting room for all residents facing to community deck

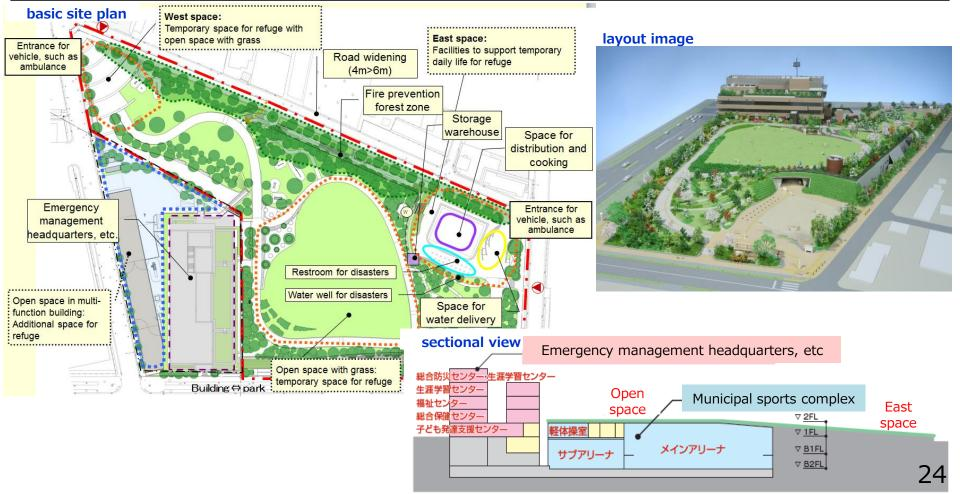


4. Preparation for the future (against urban disaster 1)



Urban development with bolstered functions for disaster-resistance [Mitaka civic center project, Tokyo]

- •Civic center and related facilities should be renovated or rebuilt because they became old and not enough earthquake-resistant.
- •Construction of integrated disaster-readiness hub with disaster-readiness park, multifunction building and civic center in the project site



4. Preparation for the future (against urban disaster²)



Building a fire-resistant, safe town

[Kyojima 3-chome District, Tokyo]

- Densely built-up area with many wooden houses and tenement houses
- •In terms of improving the disaster-resistance of this area, UR worked in collaboration with municipality to establish a disaster-prevention block.
- •Old wooden buildings were rebuilt to be more fire-resistant, and main roads in this community were widened.

before construction



一日も早い復興へ 全力で取り組んでいま

- 4. Preparation for the future (against the Nankai Trough Earthquake) U ...
 - Formulation of the "Guidelines for Disaster-resistant Town Development"
 - Consideration of "a disaster-resistant town development plan" for each regional model
 - Developing a tsunami evacuation tower, evacuation routes and other facilities





26

The central part of Naka-Tosa town, Kochi, and the tsunami evacuation tower (November 2015)



O Activities for disaster-resistant town development

Regions where tsunami damage is predicted are proceeding with study on disaster-resistant town development and other projects. UR is providing information on the Preliminary Urban Restoration Plan and other projects based on its experience in the reconstruction from the Great East Japan Earthquake.

For example,

• Reconstruction direction policy

A direction policy is important to ensure speedy decisions on reconstruction projects (whether reconstruction at the original place or relocation to upland/inland or other area) that need to combine speed and quality

Securing of necessary land

Preparation (consideration of a disaster prevention park, understanding of the land situation and so on) for accessible flat land in upland or inland areas which will become necessary for emergency disaster countermeasures, emergency temporary housing, emergency public housing and other measures at an early stage

• Systems to promote reconstruction

Local interested organizations and municipalities that concluded "mutual aid" or other agreement are expected to deepen understanding among staff members, social welfare councils and others

Thank you for your attention.



- 街に、ルネッサンス・



一日も早い復興へ 全力で取り組んでいます

Full restoration of JR Senseki Line On May 30, 2015 Photo at Nobiru station